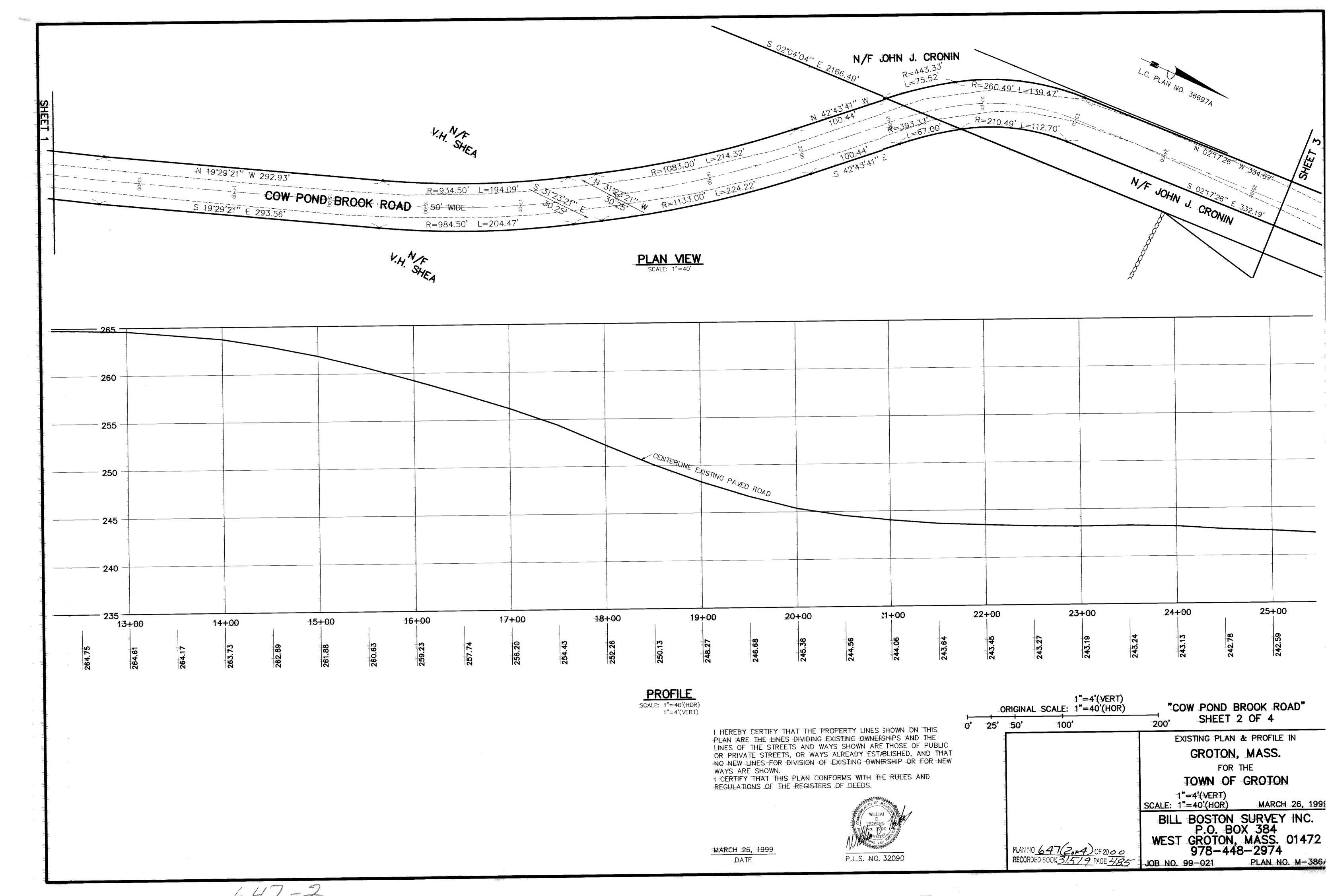
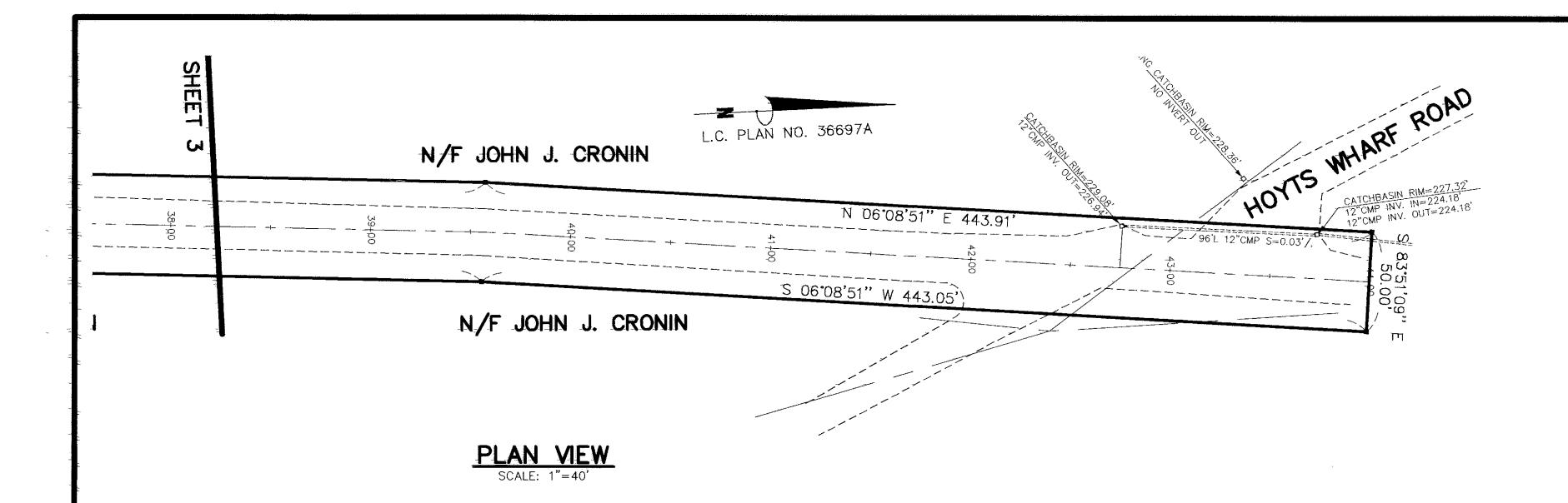
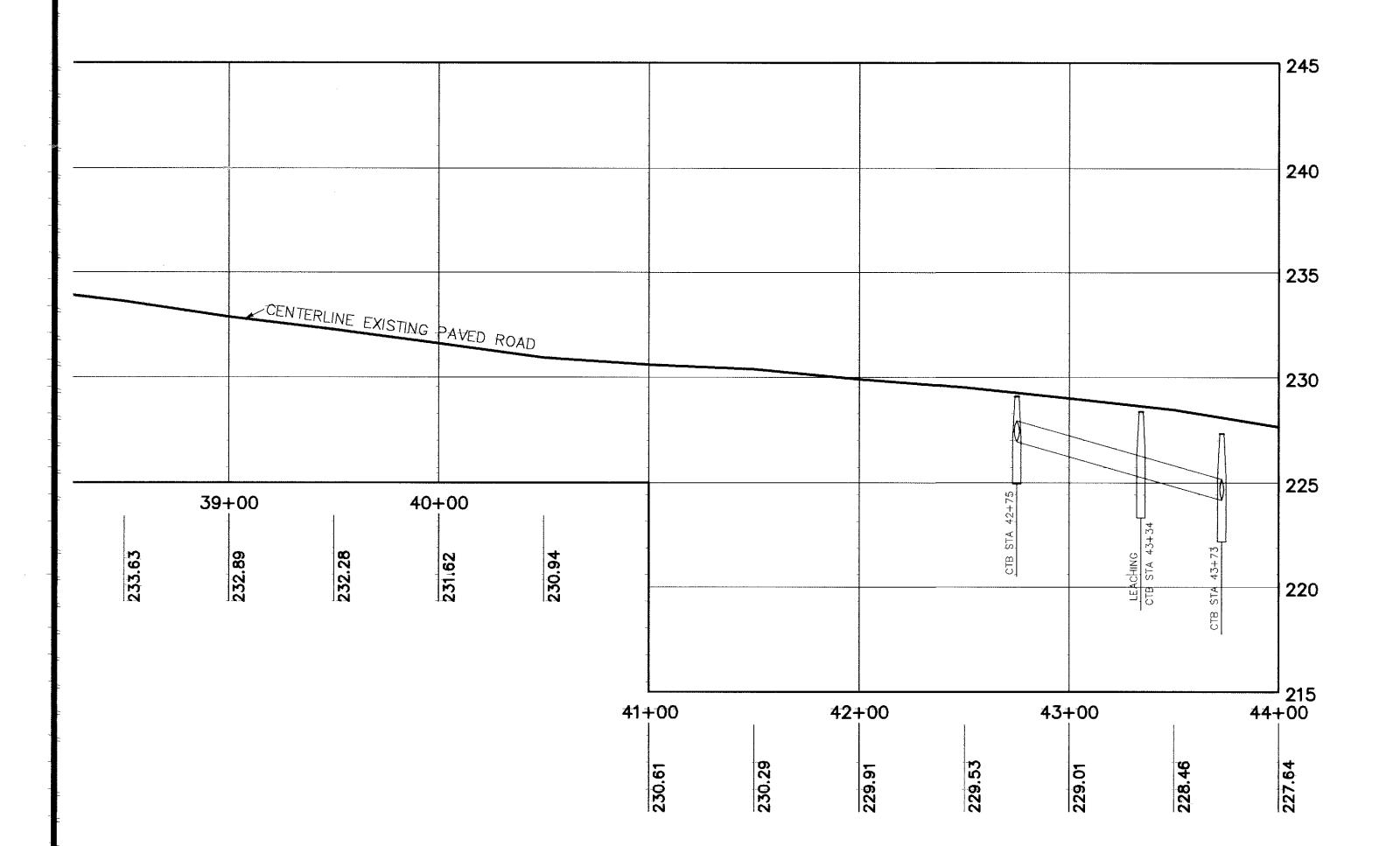
Southern Middlesex - 20/20 Perfect Vision i2 Document Detail Report

Current datetime: 10/4/2013 11:12:16 AM

Doc#	Document Type	Town	Book/Page	File Date	Consideration
647	PLAN		02000/647	06/20/2000	0.00
Property-Str	eet Address and/or Des	scription			
LOWELL RC	AD RTE 40 GROTON,	COW POND BRO	OOK ROAD GROTON, HO	OYTS WHARF ROAD G	ROTON
Grantors					
TOWN OF G	ROTON				
Grantees					
	Book/Pg Description F	Pecorded Vear			









PROFILE SCALE: 1"=40'(HOR) 1"=4'(VERI)

I HEREBY CERTIFY THAT THE PROPERTY LINES SHOWN ON THIS PLAN ARE THE LINES DIVIDING EXISTING OWNERSHIPS AND THE LINES OF THE STREETS AND WAYS SHOWN ARE THOSE OF PUBLIC OR PRIVATE STREETS, OR WAYS ALREADY ESTABLISHED, AND HAT NO NEW LINES FOR DIVISION OF EXISTING OWNERSHIP OR FOR NEW WAYS ARE SHOWN.

I CERTIFY THAT THIS PLAN CONFORMS WITH THE RULES AND REGULATIONS OF THE REGISTERS OF DEEDS.



MARCH 26, 1999 DATE



1"=4'(VERT)
ORIGINAL SCALE: 1"=40'(HOR) "COW POND BROOK ROAD" SHEET 4 OF 4 0' 25' 50' 100' 200' EXISTING PLAN & PROFILE IN GROTON, MASS. FOR THE TOWN OF GROTON 1"=4'(VERT) SCALE: 1"=40'(HOR) MARCH 26, 1999

BILL BOSTON SURVEY INC. P.O. BOX 384 WEST GROTON, MASS. 01472 978-448-2974 JOB NO. 99-021 PLAN NO. M-386A

